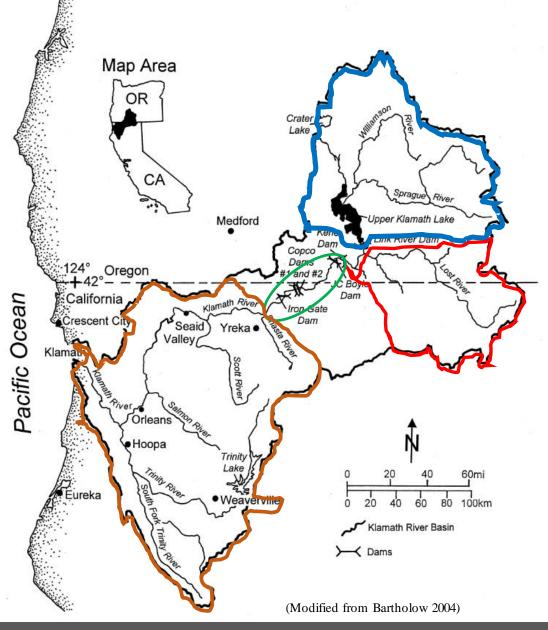
Klamath River Basin Water Quality Overview

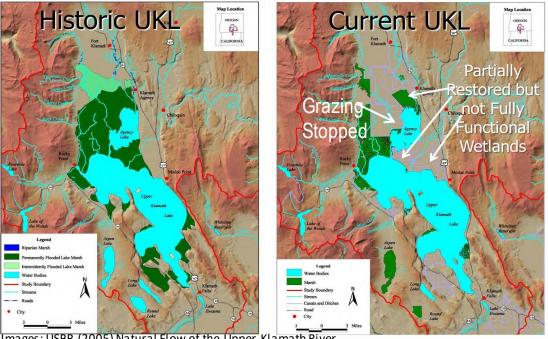
Liam Schenk – U.S. Geological Survey

Jacob Kann – Aquatic Ecosystem Sciences, LLC


Water Quality Overview Format




Upper Klamath Basin









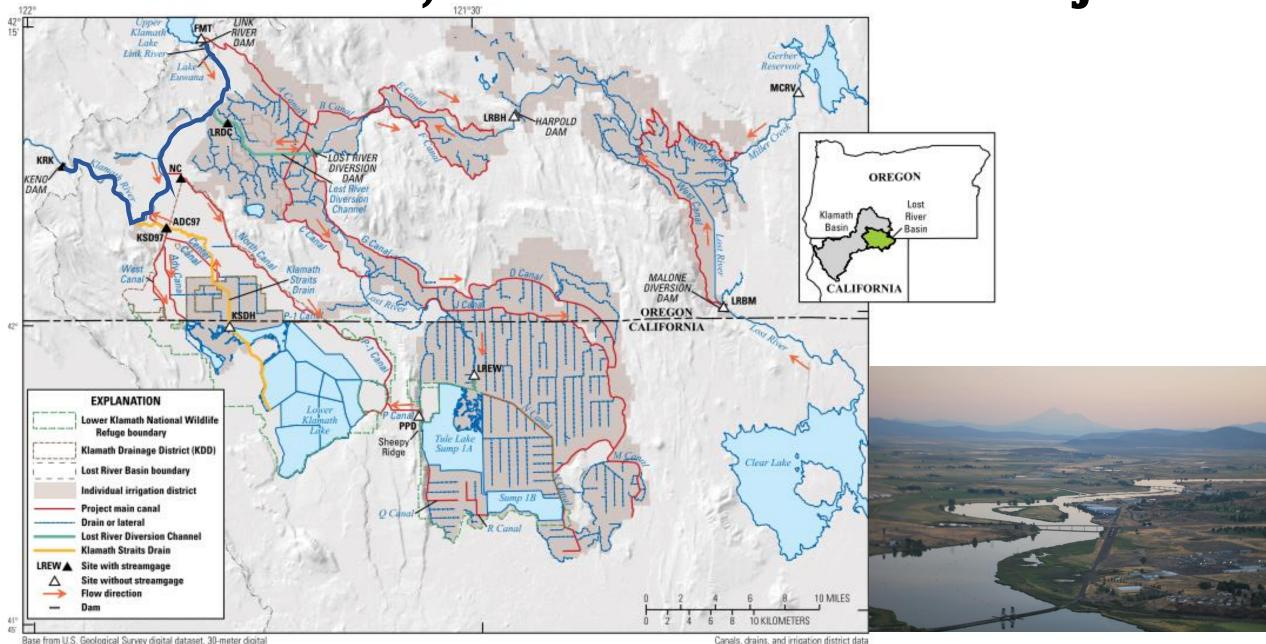








Link-Keno Reach, Klamath Reclamation Project



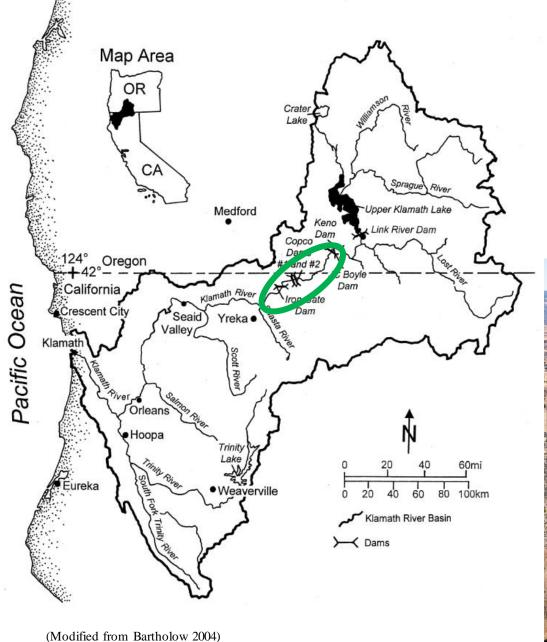
Base from U.S. Geological Survey digital dataset, 30-meter digital elevation model, and other digital data, various scales.

(From Schenk et al., 2018)

Canals, drains, and irrigation district data provided by Bureau of Recalamation.

(Photo Credit: Chauncey Anderson)

Hydroelectric Reach





<u>Copco 1 Dam</u>. Photo Credit: https://klamathrenewal.org/the-project/





Iron Gate Dam and Reservoir. Photo Credit: https://www.hcn.org/issues/53.9/indigenous -affairs-dams-will-klamath-salmon-outlast-the-dam-removal-process

Middle/Lower Klamath



Klamath Tribal Water Quality Consortium

